Board of Education Meeting #5 November 12, 2020

Scope

- Site Selection
- Available Sites
- Other Sites
- Existing Sites

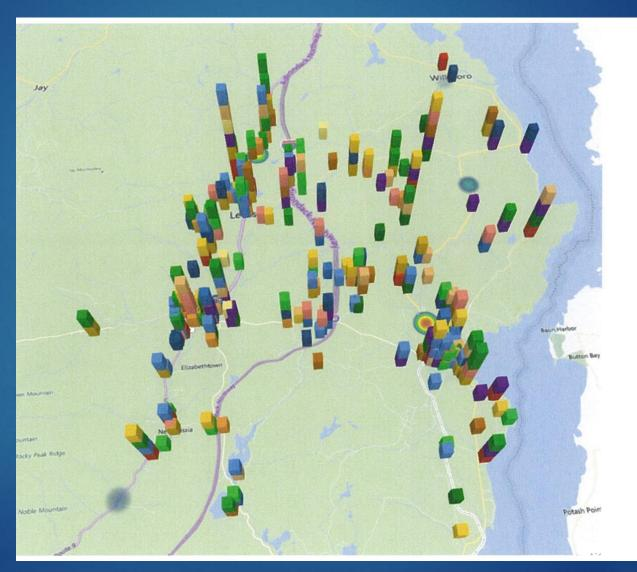
Schedule

What's Next?



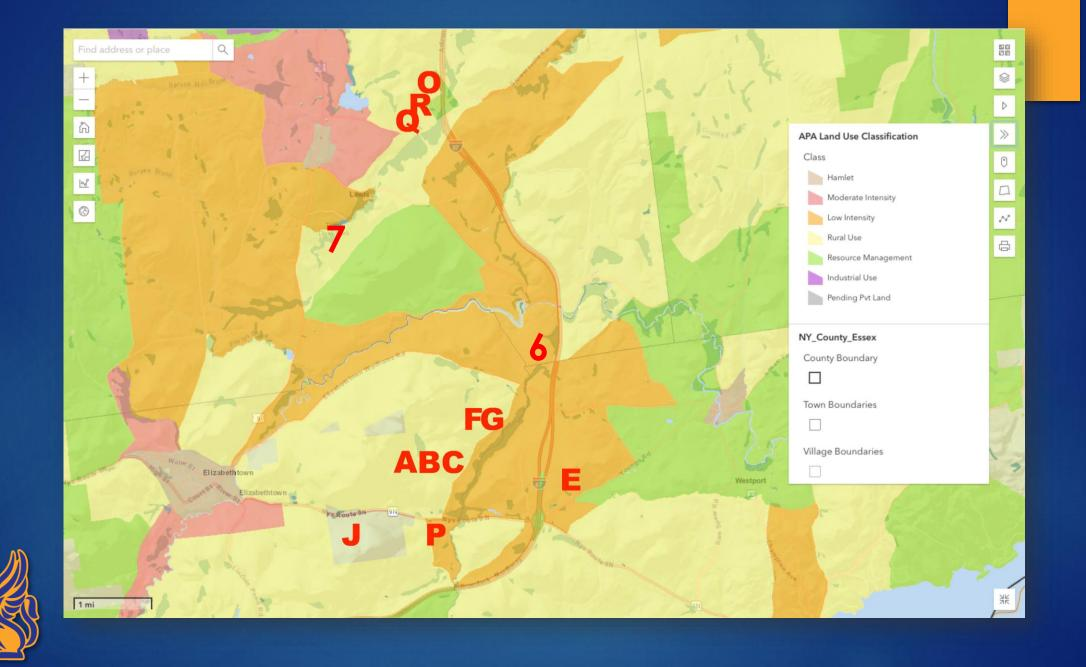


Student Population Distribution







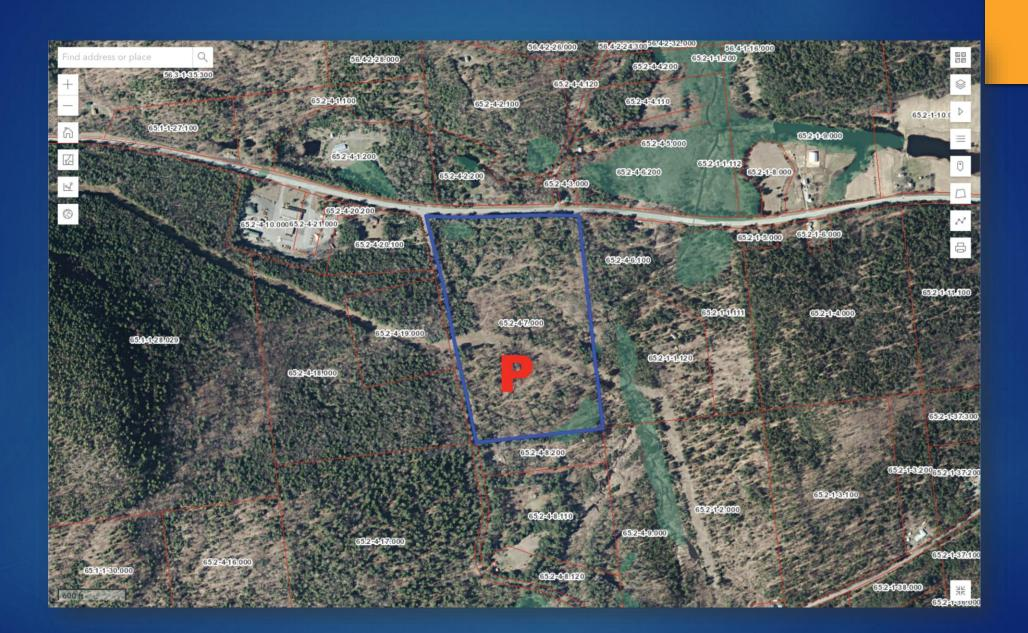




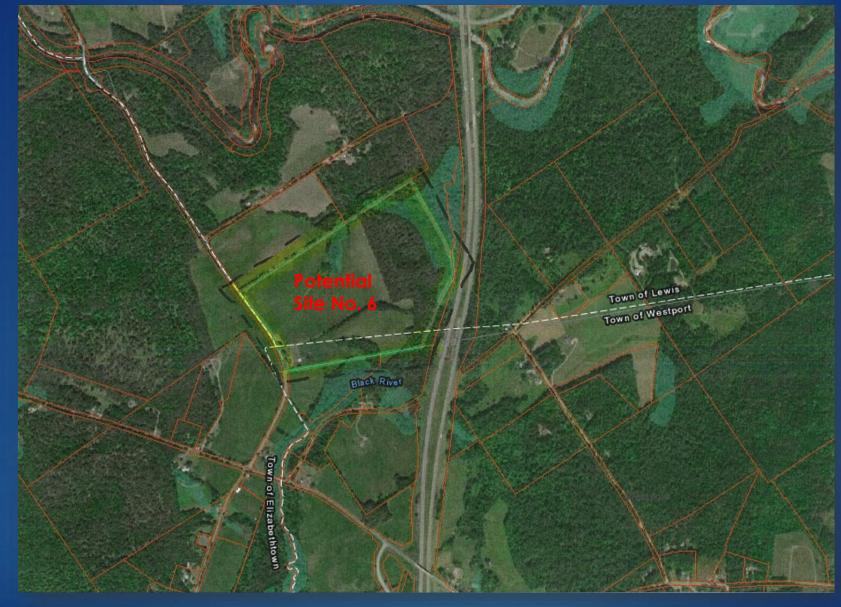








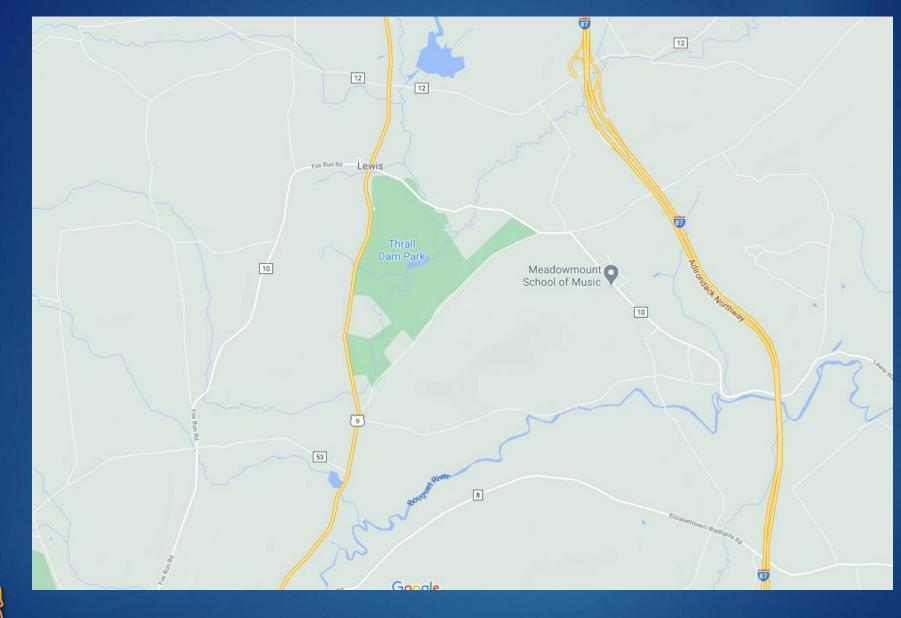




Tax ID 56.2-3-20.000 80.6 Acres



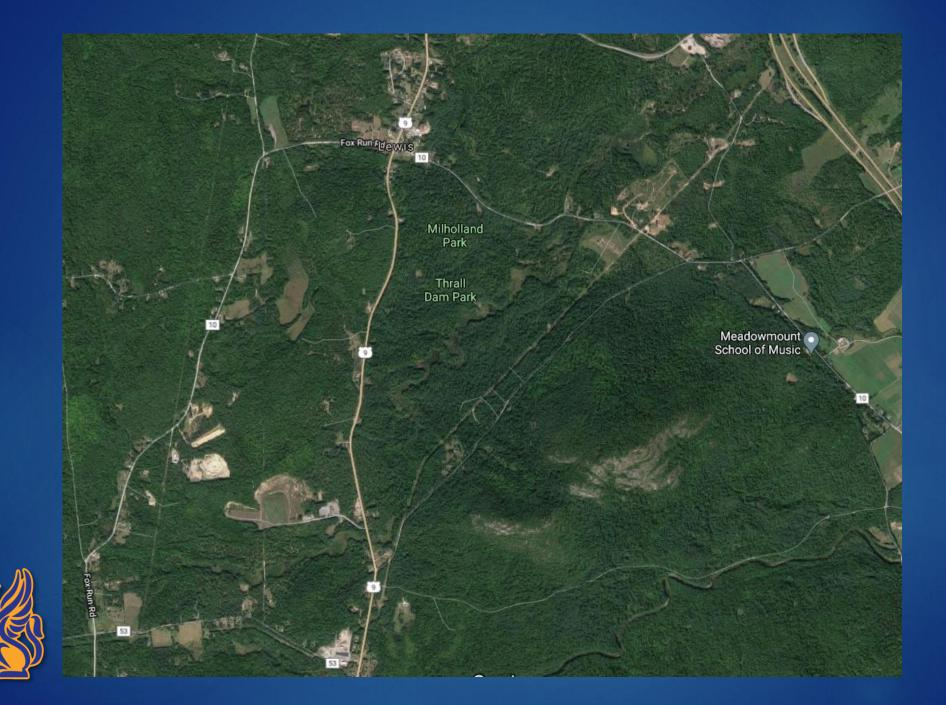




Site #7 Thrall Dam Park








Site #7 Thrall Dam Park













Boquet Valley CSD - Mountain View Campus

-18:220

+ He 15 8 000

-BEFEE

the state of the second

Stalling and a stall a

all in the second

3335

This for ALL BULLERS

1111111

-

0 60

. 23

Press Lange 13 7

ATAN

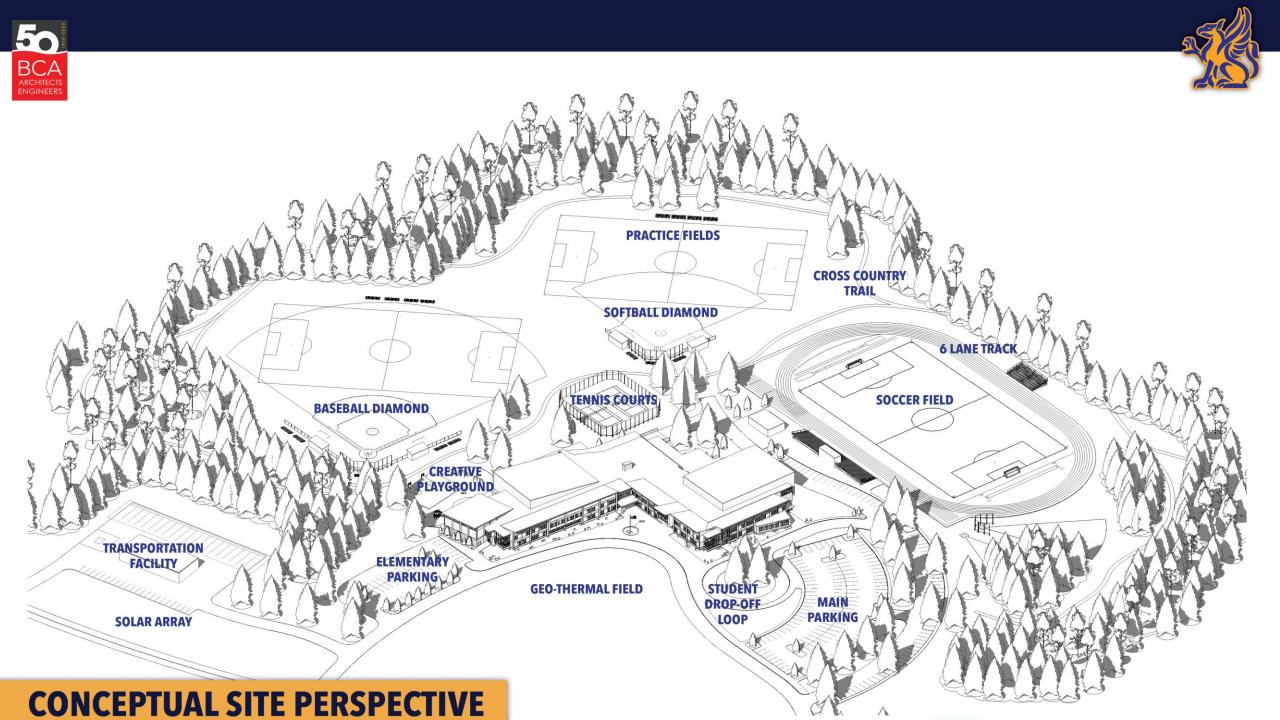
Board of Education Meeting #5 November 12, 2020

What's Next?

- Analyze and Rank Alternative Sites
- Continue Discussions w/ Mitchell Family
- Select Best Option
- Building Conditions Survey
- Perform Site Testing and Survey
- > Test well, soil bearing, percolation, archeological
- Secure Option to Purchase
- Prepare DEIS and Permit Applications
- Continue with Building Programming
- Facilities Committee Meet, November 24, 2020
- Submit Preliminary Data to SED
- Conduct Stakeholder Meetings
- Schedule Public Forum















| Letter | Tax ID | Acreage | Address | Owner | | |
|--------|--------------|---------|----------------------------------------|------------------------------|--|--|
| Q | 47.2-1-30.21 | 14.5 | 707 Stowersville Road Lewis | Pierces Service Station | | |
| R | 47.2-1-30.22 | 26.31 | Stowersville Road Lewis | Pierces Service Station | | |
| 0 | 47.2-1-3.112 | 25.6 | Stowersville Road Lewis | Leon and Kristine Vanderpool | | |
| | | | | | | |
| E | 56.4-1-7 | 57.5 | Youngs Road Westport | The Shnider Family | | |
| | | | | | | |
| Α | 56.3-1-34 | 258 | County Route 8 Elizabethtown | Herbert and Alice Jones | | |
| В | 56.4-2-28 | 144.4 | Brainards Forge Road Elizabethtown | Herbert and Alice Jones | | |
| С | 56.4-2-26 | 133.5 | 105 Brainards Forge Road Elizabethtown | Herbert and Alice Jones | | |
| | | | | | | |
| Р | 65.2-4-7.000 | 53.3 | NYS Route 9 Elizabethtown | Connie and Katherine Dennis | | |
| | | | | | | |
| F | 56.4-2-3.002 | 50 | Brainards Forge Road Elizabethtown | Charles Moisan | | |
| G | 56.4-2-7 | 202.7 | 249 Brainards Forge Road Elizabethtown | Charles Moisan | | |
| J | 65.1-1-23 | 97.6 | NYS Route 9 Elizabethtown | Charles Moisan | | |





| Boquet | Valley CSD | | | | | | | | | | | | 2020-064 |
|----------|---------------------------------------|------------------|-------------------|---------------|----------|-------|---------|------------------------|-------------|----------|--------------|-------------------------------------------------------------------------------------------------------------------------------|-----------------------------------------------------|
| Site Sel | ection Matrix | | | | | | | | | | | | 07.30.20 |
| Parcel | Description | Central location | Schoolenvironment | Public access | Tertain | Water | Seuter. | leeconjoanum | StQA issues | Wellands | Habitat Fage | Entennentierin Entenneereerinentierin Strop sensitive area Solibearine capacity Water table Oseeloomeent costs | Comments |
| 2,22,22 | County Rte 8, Elizabethtown | yes | 258 | secondary | mountain | no | no | rural use | | yes | yes | mountain high | |
| В | Brainards Forge Rd, Elizabethtown | yes | 144.4 | secondary | rolling | no | no | rural use | | yes | yes | meadow high | Poor site access conditions |
| С | 105 Brainards Forge Rd, Elizabethtown | yes | 133.5 | secondary | hill | no | no | rural use | | yes | yes | wooded high | |
| E | Youngs Road, Westport | yes | 57.5 | secondary | sloping | no | no | low intensity | | yes | | wooded high | |
| F | Brainards Forge Rd, Elizabethtown | yes | 50 | secondary | rolling | no | no | rural use | | yes | yes | wooded medium | |
| G | 249 Brainards Forge Rd, Elizabethtown | yes | 20 2.7 | secondary | rolling | no | no | rural use | | yes | yes | wooded medium | |
| J | NYS Rte 9, Elizabethtown | no | 97.6 | primary | hill | no | no | | | | | wooded high | hill side site |
| м | US Rte 9 | no | 22.8 | primary | | no | no | hamlet | | | | wooded | |
| N | US Rte 9 | no | 46.2 | primary | | no | no | hamlet | | | | wooded | |
| Р | NYS Rte 9, Elizabethtown | no | 53.3 | | sloping | no | no | low intensity | | yes | | wooded high | Bisected by electric utility |
| Q | 770 Stoverville Road, Lewis | yes | 14.5 | primary | flat | no | no | rural use | | yes | no | wooded low | |
| R | Stoversville Road, Lewis | yes | 26.31 | primary | flat | no | no | rural use | | yes | no | meadow low West | ern property line abutts 87 off ramp and is visable |
| o | Stoversville Road, Lewis | yes | 25.6 | secondary | flat | no | no | resource management | | уes | no | meadow low wooded | from 87 corridor |
| 6 | Brainards Forge Rd, Lewis | yes | 80.6 | secondary | rolling | no | no | rural use | wetlands | yes | no | bats meadow/ low Woo wooded | l lot buffers 87 from view. Black River flood zon e |





