PRESENTATION TO CENTRAL SCHOOL DISTRICT

AUGUST 13, 2020

Facilities Committee Meeting #2

August 27, 2020

Scope

- Site Selection
- Building Programming

Budget

- Maximize Cost Allowance
- Order of Magnitude Estimates

Schedule

What's Next?

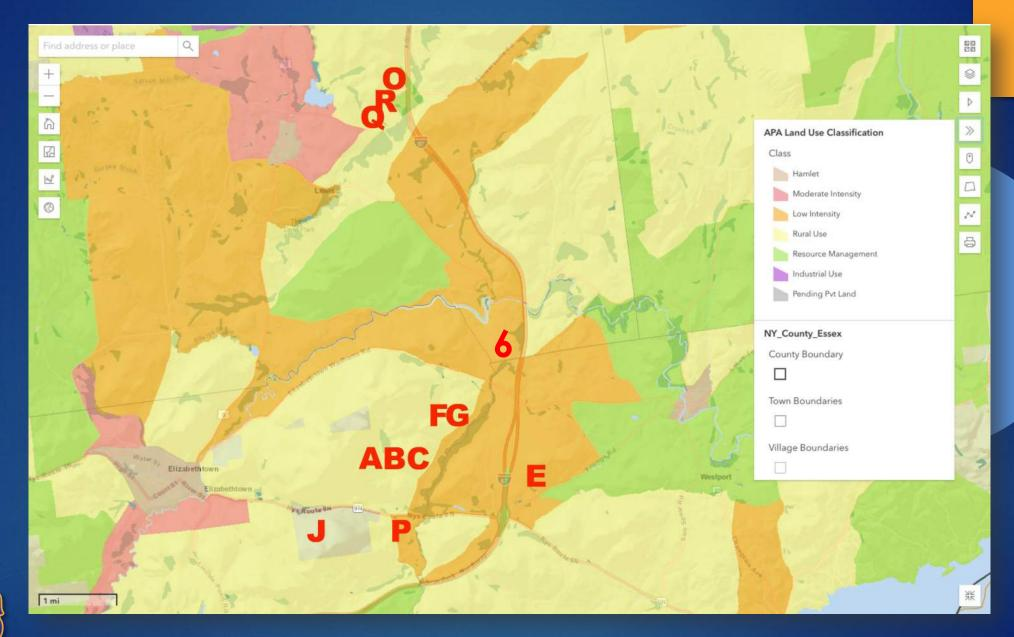




Letter	Tax ID	Acreage	Address	Owner			
Q	47.2-1-30.21	14.5	707 Stowersville Road Lewis	Pierces Service Station			
R	47.2-1-30.22	26.31	Stowersville Road Lewis	Pierces Service Station			
0	47.2-1-3.112	25.6	Stowersville Road Lewis	Leon and Kristine Vanderpool			
E	56.4-1-7	57.5	Youngs Road Westport	The Shnider Family			
A	56.3-1-34	258	County Route 8 Elizabethtown	Herbert and Alice Jones			
В	56.4-2-28	144.4	Brainards Forge Road Elizabethtown	Herbert and Alice Jones			
C	56.4-2-26	133.5	105 Brainards Forge Road Elizabethtown	Herbert and Alice Jones			
P	65.2-4-7.000	53.3	NYS Route 9 Elizabethtown	Connie and Katherine Dennis			
F	56.4-2-3.002	50	Brainards Forge Road Elizabethtown	Charles Moisan			
G	56.4-2-7	202.7	249 Brainards Forge Road Elizabethtown	Charles Moisan			
J	65.1-1-23	97.6	NYS Route 9 Elizabethtown	Charles Moisan			
2.				1			









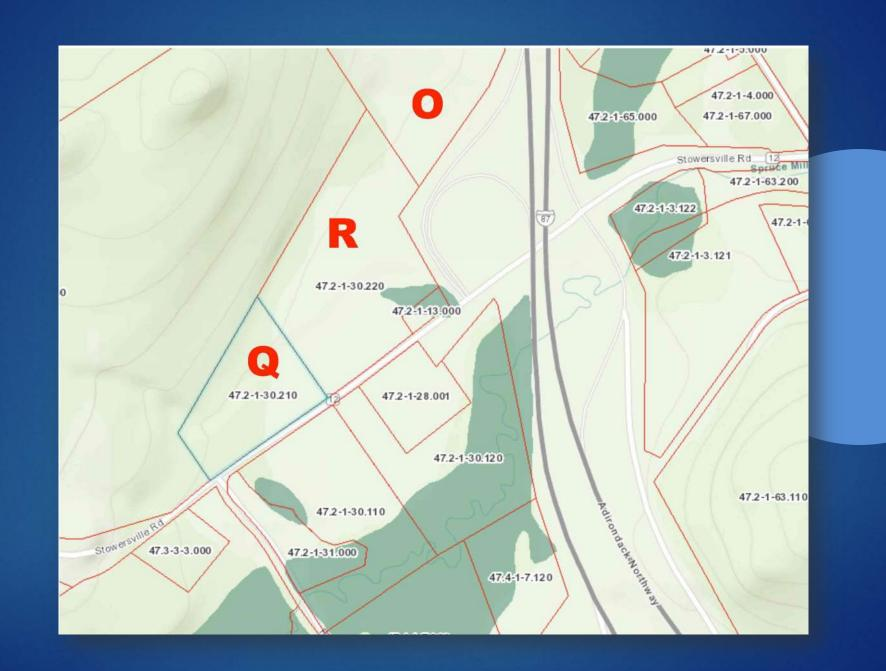


Rodnet	: Valley CSD												2020-064
Site Sel	ection Matrix												07.30.20
Parcel	Description	Contra/location	Areage	Public access	Temain	Water	Semer	Feermonaumy, Feerm	Neumos Weilmos	Habilat Fac	Friday Berry Soll Destrices of	Developmen.	Comments
А	County Rte 8, Elizabethtown	yes	258	secondary	mountain	no	no	rural use	yes	yes	mountain	high	
В	Brainards Forge Rd, Elizabethtown	yes	144.4	secondary	rolling	no	no	rural use	yes	yes	meadow	high	Poor site access conditions
С	105 Brainards Forge Rd, Elizabethtown	γes	133.5	secondary	hill	no	no	rural use	yes	yes	wooded	high	
É	Youngs Road, Westport	yes	57.5	secondary	sloping	no	no	lowintensity	γes		wooded	high	
F	Brainards Forge Rd, Elizabethtown	yes	50	secondary	rolling	no	no	rural use	yes	yes	wooded	medium	
G	249 Brainards Forge Rd, Elizabethtown	yes	202.7	secondary	rolling	no	no	rural use	yes	yes	wooded	medium	
J	NYS Rte 9, Elizabethtown	no	97.6	primary	hill	no	no				wooded	high	hill side site
М	US Rte 9	no	22.8	primary		no	no	hamlet			wooded		
N	US Rte 9	no	46.2	primary		no	no	hamlet			wooded		
Р	NYS Rte 9, Elizabethtown	no	53.3		sloping	no	no	lowintensity	yes		wooded	high	Bisected by electric utility
Q	770 Stoverville Road, Lewis	yes	14.5	primary	flat	no	no	rural use	yes	no	wooded	low	
R	Stoversville Road, Lewis	yes	26.31	primary	flat	no	no	rural use	yes	no	meadow	low	Western property line abutts 87 off ramp and is visable
o	Stoversville Road, Lewis	yes	25.6	secondary	flat	no	no	resource management	yes	no	mesdow wooded	low	from 87 corridor
6	Brainards Forge Rd, Lewis	yes	80.6	secondary	rolling	no	no	rural use wet lands	γes	no	bats meadow/ wooded	low	Wood lot buffers 87 from view. Black River flood zone.



Site Selection Criteria Matrix

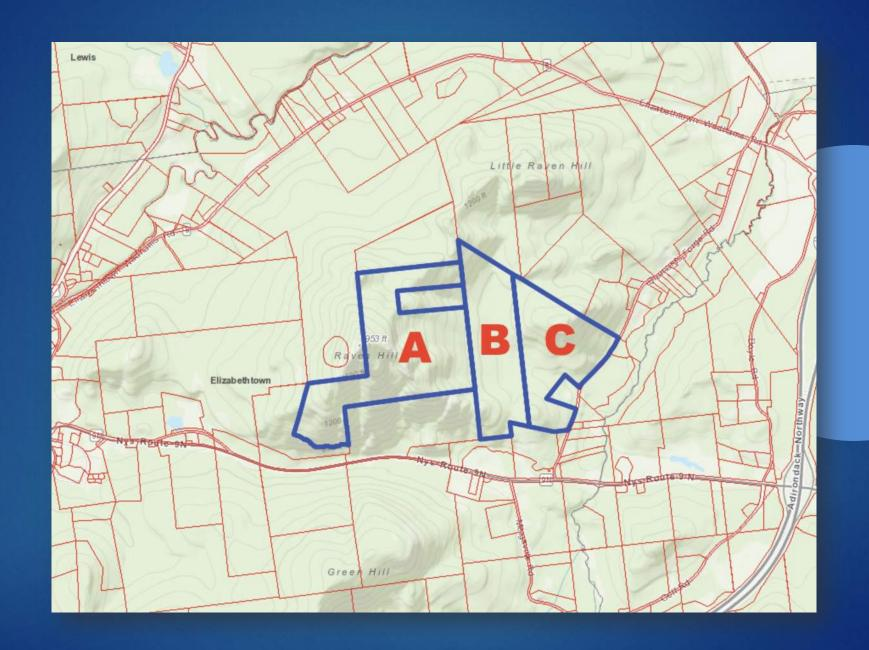




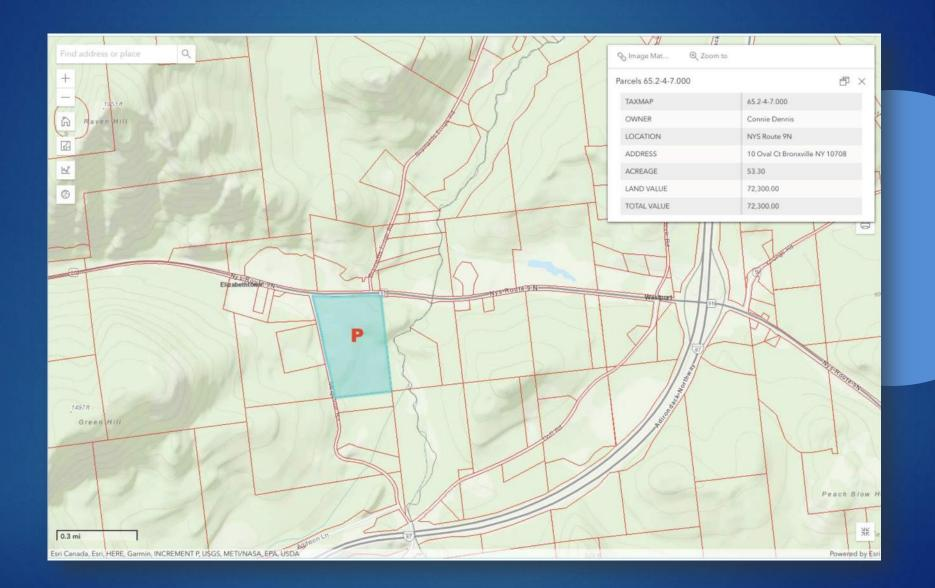




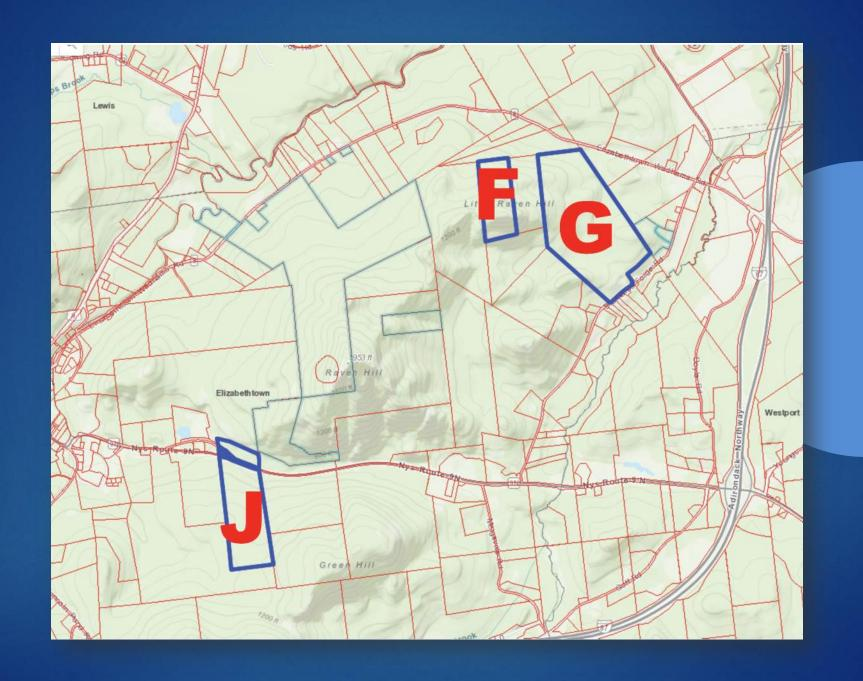












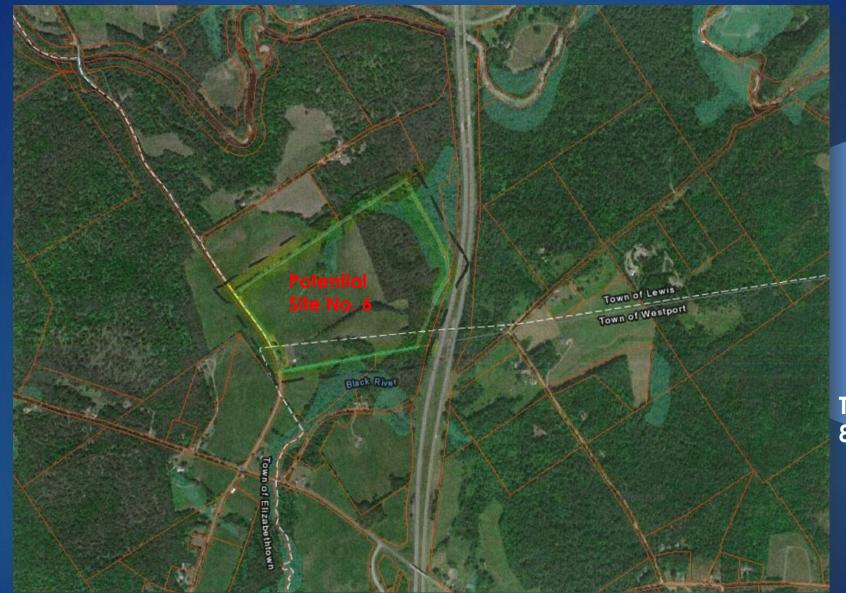




Tax ID 56.2-3-20.000 80.6 Acres













Flood Zone C



Student Population Distribution

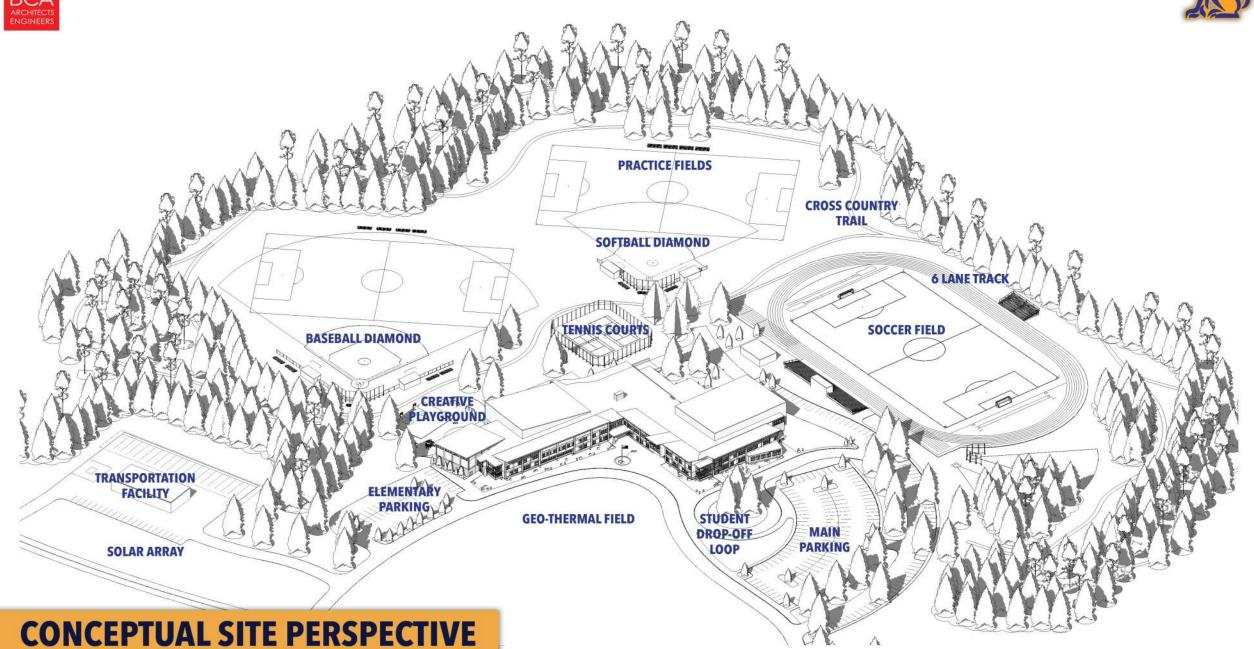


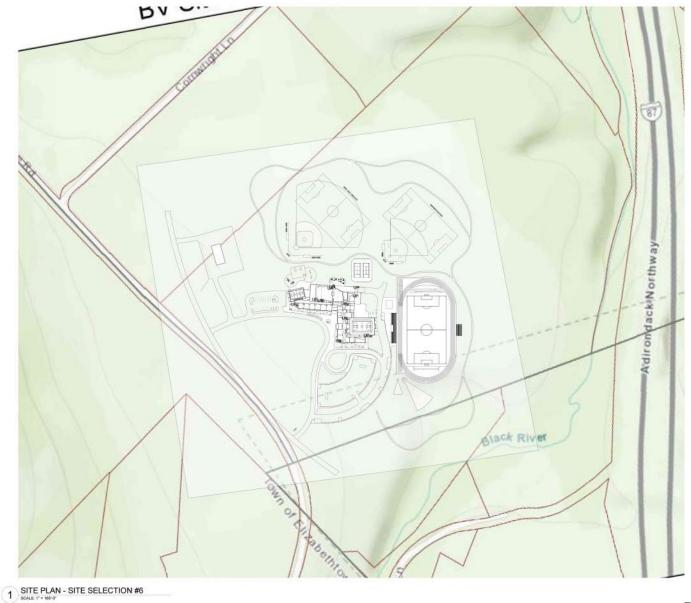
Soil Classifications

















Facilities Committee Meeting #2

August 27, 2020

What's Next?

- Confirm Property Preference
- Perform Site Testing and Survey
- Test well, soil bearing, percolation, archeological
- Secure Option to Purchase
- Prepare DEIS and Permit Applications
- Continue with Building Programming
- BOE Meet, September 10, 2020
- Submit Preliminary Data to SED
- Conduct Stakeholder Meetings
- Schedule Public Forum



