# Facilities Committee Meeting #6

December 17, 2020

#### Scope

- Site Selection
- Building Program Review

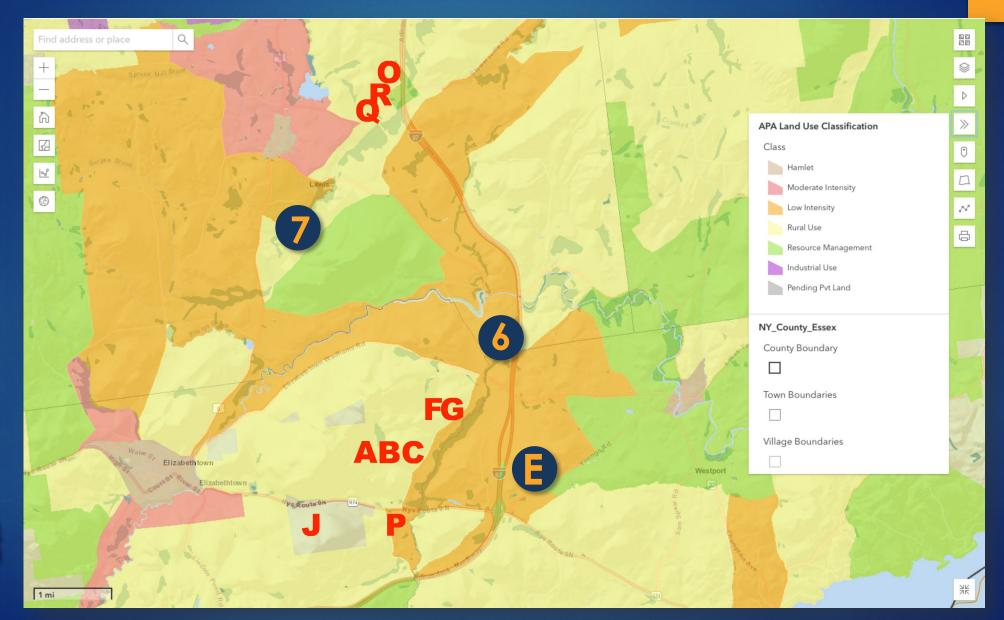
#### Schedule

What's Next?





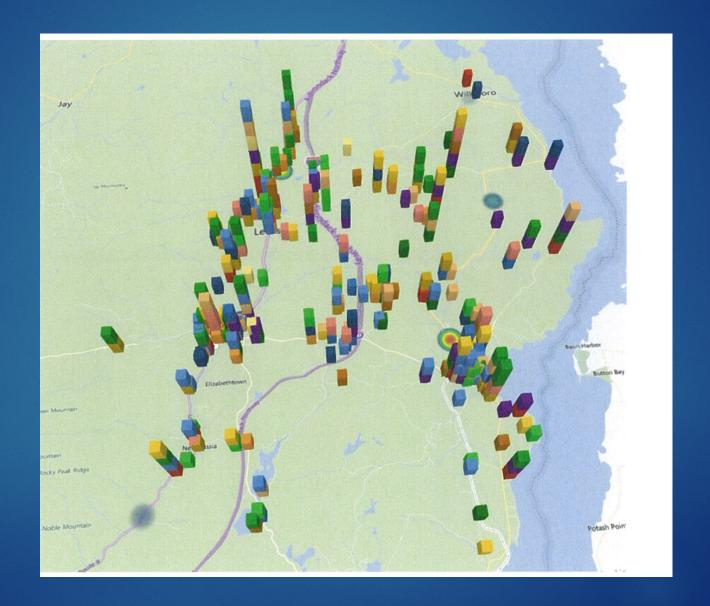
#### POTENTIAL BUILDING SITES







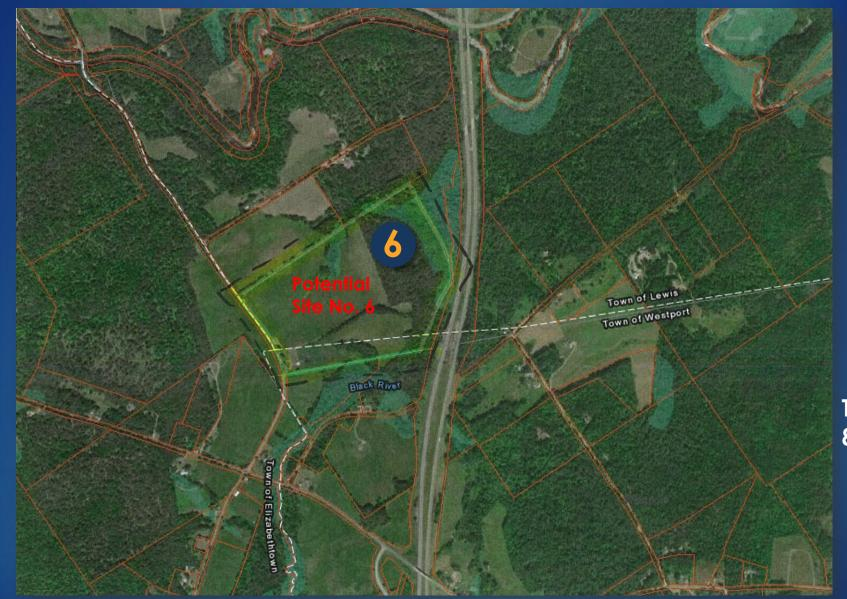
## STUDENT POPULATION DISTRIBUTION







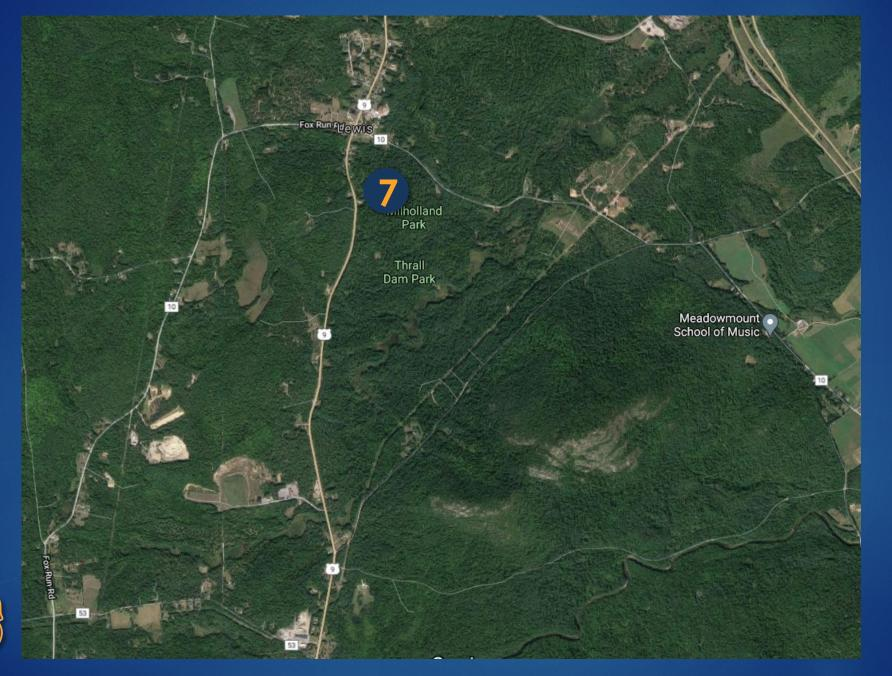












Site #7
Thrall Dam Park















Site #7 Thrall Dam Park











#### **Boquet Valley CSD** 2020-064 12.07.20 Pre-development and Major Site Expenses max purchase price to equate to Thrall Dam property value Parcel location acreage Youngs Road, Westport 57.5 250000 350000 200000 250000 150000 250000 150000 300000 1900000 -675000 Brainards Forge Rd, Lewis 69.6 370000 250000 150000 1000000 1770000 -545000 Thrall Dam Park, Lewis 100 350000 350000 60000 15000 150000 300000 1225000 assumes land is free and County provides clearing Westport Facility develop adjacent Town property for play fields Elizabethtown Facilty purchase acreage off campus for play fields

Boquet Valley CSD Predevelopment and Major Site Expenses	Thrall Dam Park	Brainards Forge Road	Net
item	100	69.6	
tree cutting stump removal rock blasting mass grading 3 Ph power water septic campus access point improvements	350000 350000 60000 150000 150000 300000	270000 250000 150000 300000	350000 350000 -210000 -235000 0
total pre-development costs	1225000	970000	255000
roadway upgrades _ totals	1225000	700000 1670000	-700000 -445000



Pre-development Cost Analysis











## Facilities Committee Meeting#6

December 17, 2020

#### What's Next?

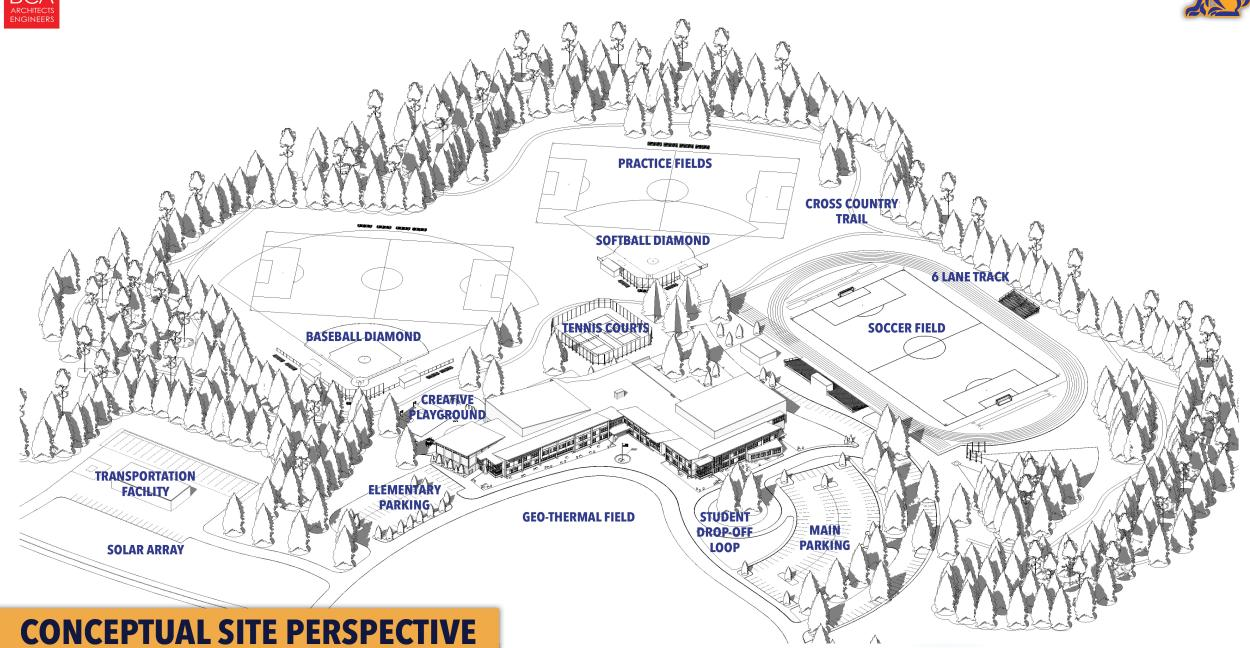
- Objectively Consider Site Attributes
- Weigh the Features & Benefits of Each
- Select Best Option to Pursue
- Perform Site Testing and Surveys
- Secure an Option to Purchase
- Prepare DEIS and Permit Applications
- Continue with Programming
- Board of Education Meet, January 14, 2021
- Submit Preliminary Data to SED
- Conduct Stakeholder Meetings
- Schedule Public Forum

















**Boquet Valley CSD** 2020-064 08.30.20 Site Selection Matrix Parcel Description **Comments** County Rte 8, Elizabethtown rural use Brainards Forge Rd, Elizabethtown Poor site access conditions yes yes yes high 105 Brainards Forge Rd, Elizabethtown rural use Youngs Road, Westport 57.5 secondary sloping low intensity wooded Brainards Forge Rd, Elizabethtown wooded 249 Brainards Forge Rd, Elizabethtown rural use wooded NYS Rte 9, Elizabethtown hill side site 22.8 hamlet wooded US Rte 9 no hamlet wooded NYS Rte 9, Elizabethtown 53.3 low intensity Bisected by electric utility 770 Stoverville Road, Lewis 14.5 rural use Stoversville Road, Lewis Western property line abutts 87 offramp and is visable 26.31 rural use meadow from 87 corridor meadow Stoversville Road, Lewis wooded meadow, Brainards Forge Rd, Lewis Wood lot buffers 87 from view. Black River flood zone. wooded



7

Thrall Dam Park

Westport Facility

Elizabethtown Facilty

## Site Selection Analysis

school



County would donate property and clear land.

could incorporate fairgrounds acreage to expand site

lacks adequate area for sports fields