Facilities Committee Meeting #7

February 4, 2021

Scope

Site & Building Concept Plans

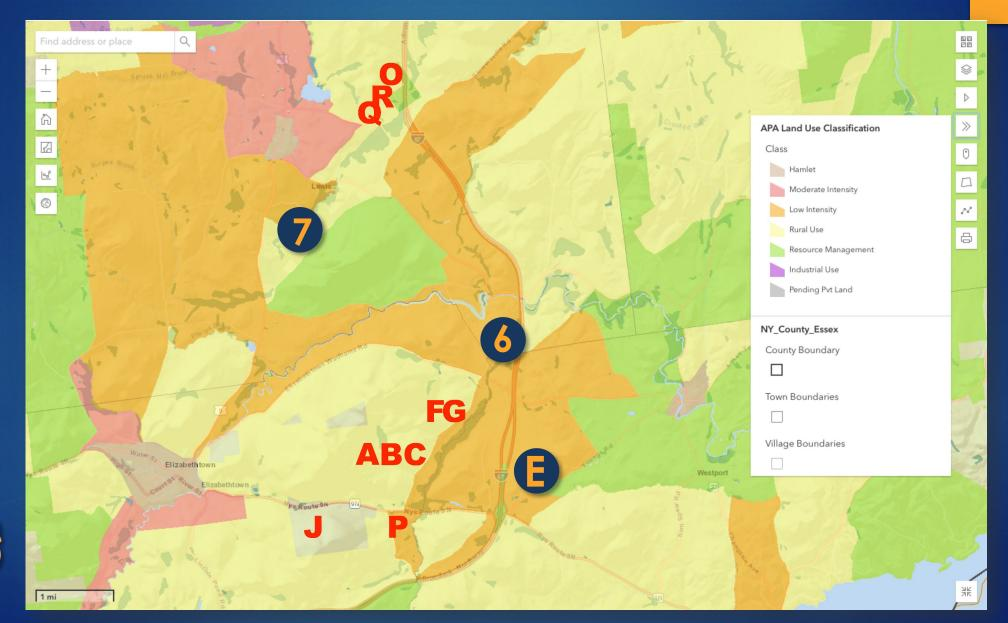
Budget Schedule

What's Next?





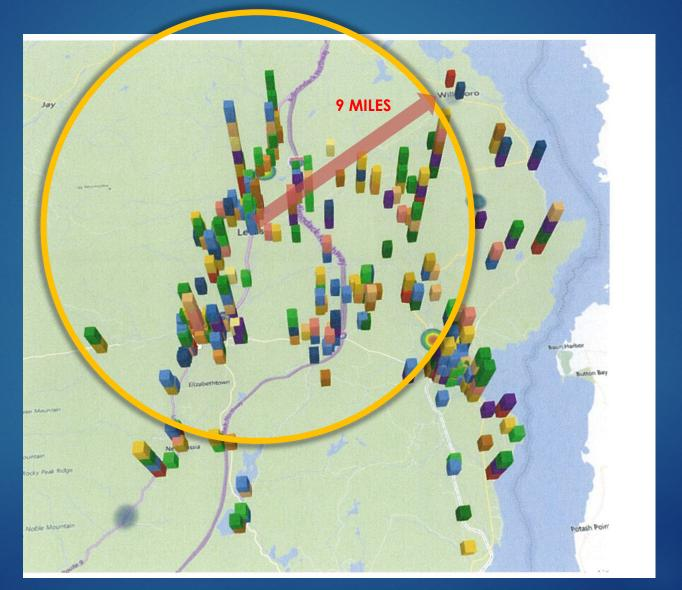
POTENTIAL BUILDING SITES





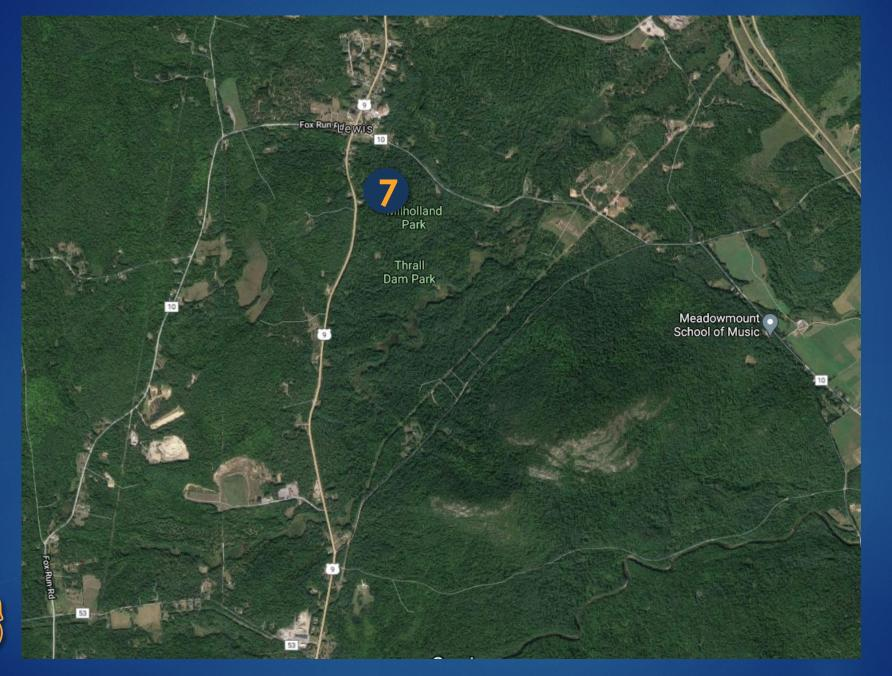


Student Population Distribution









Site #7
Thrall Dam Park











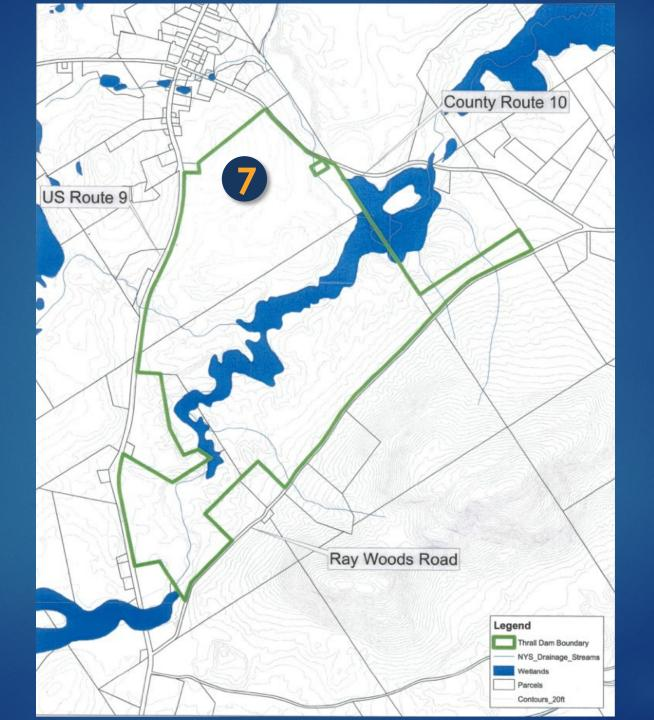




Site #7 Thrall Dam Park



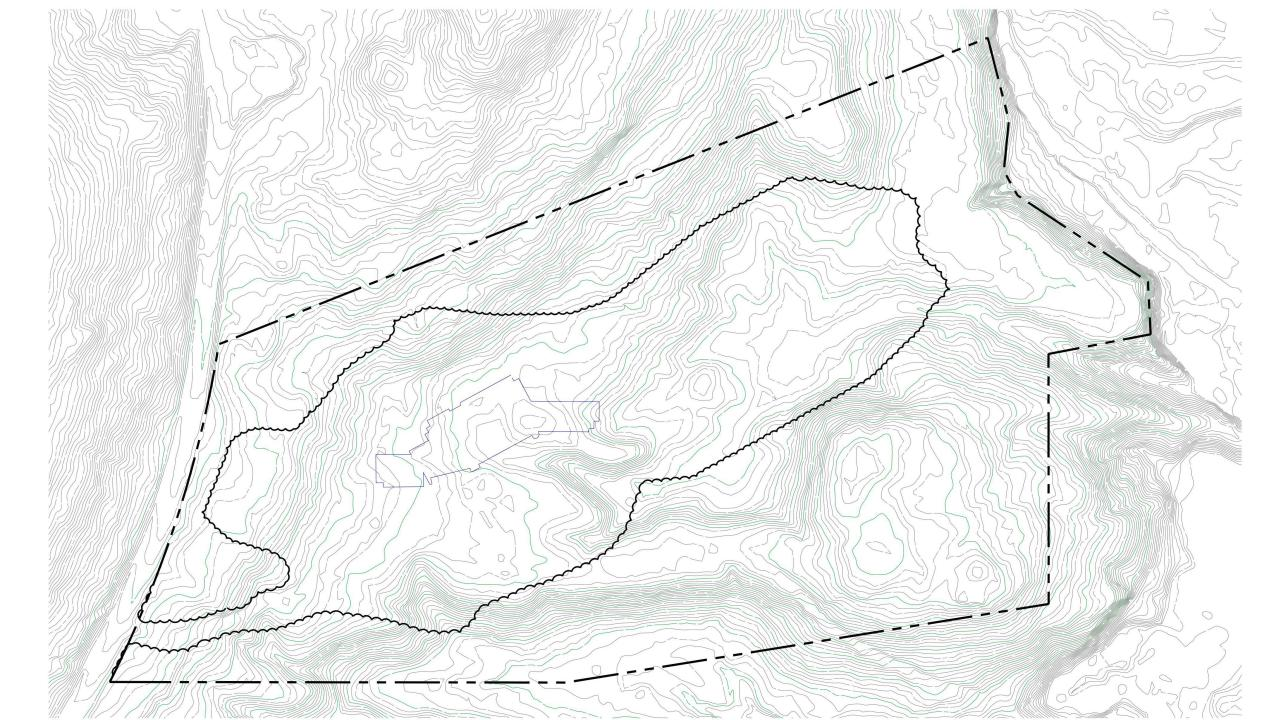


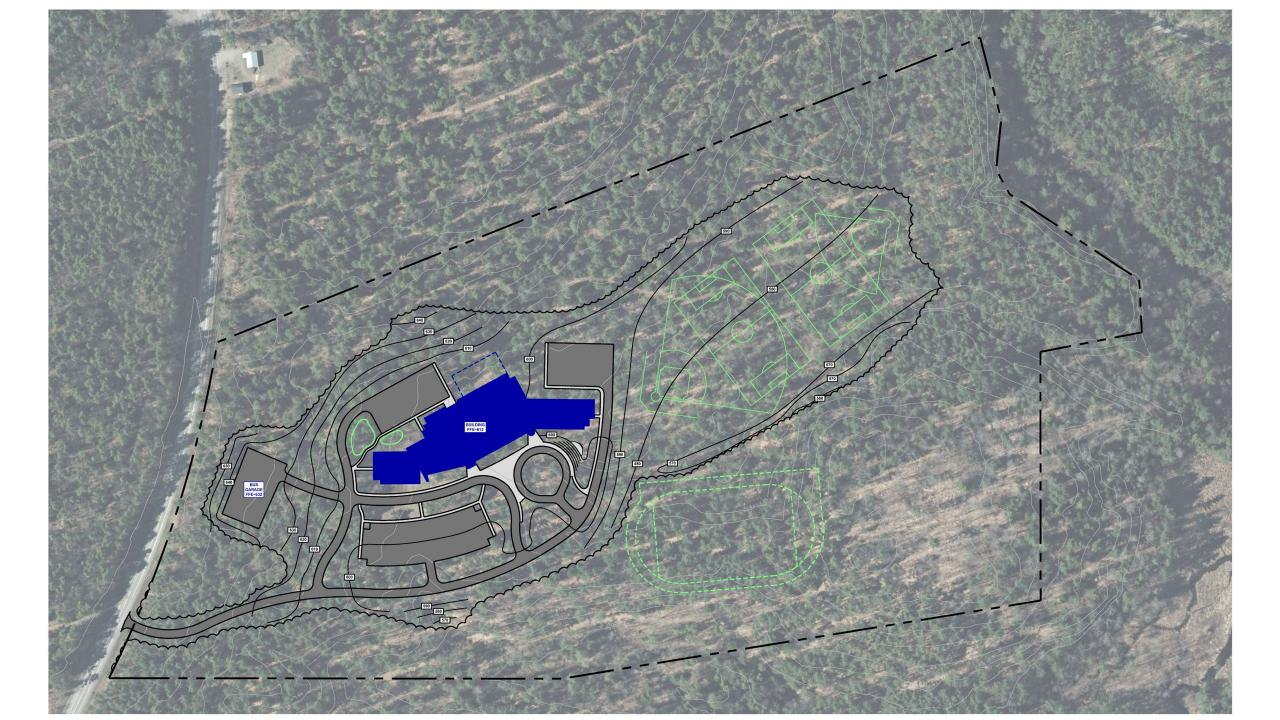




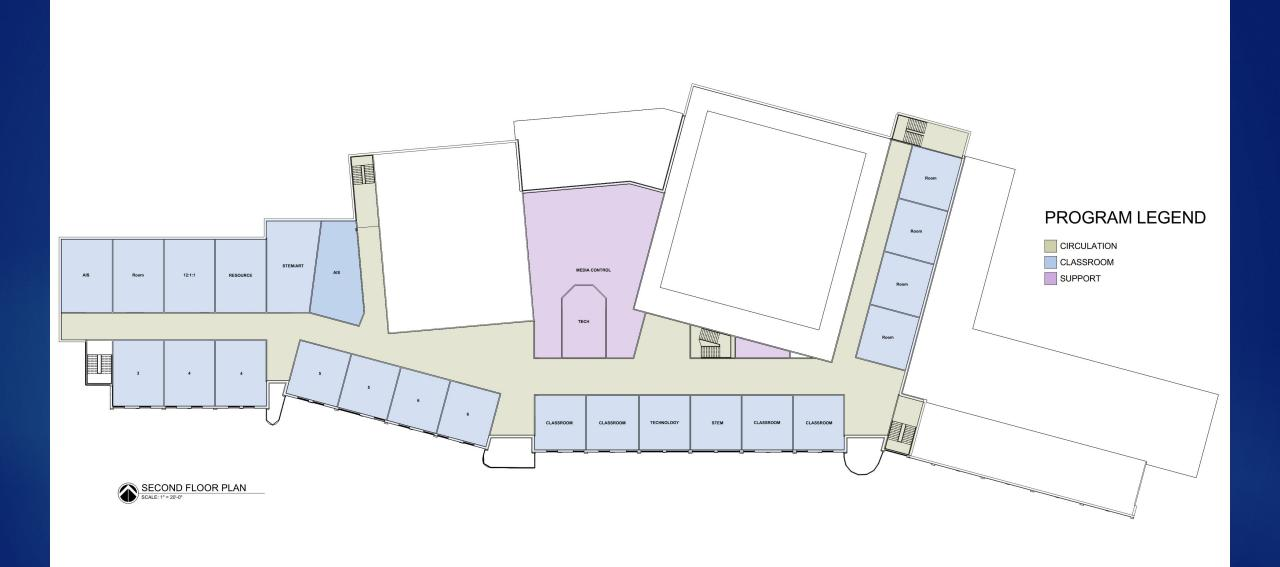


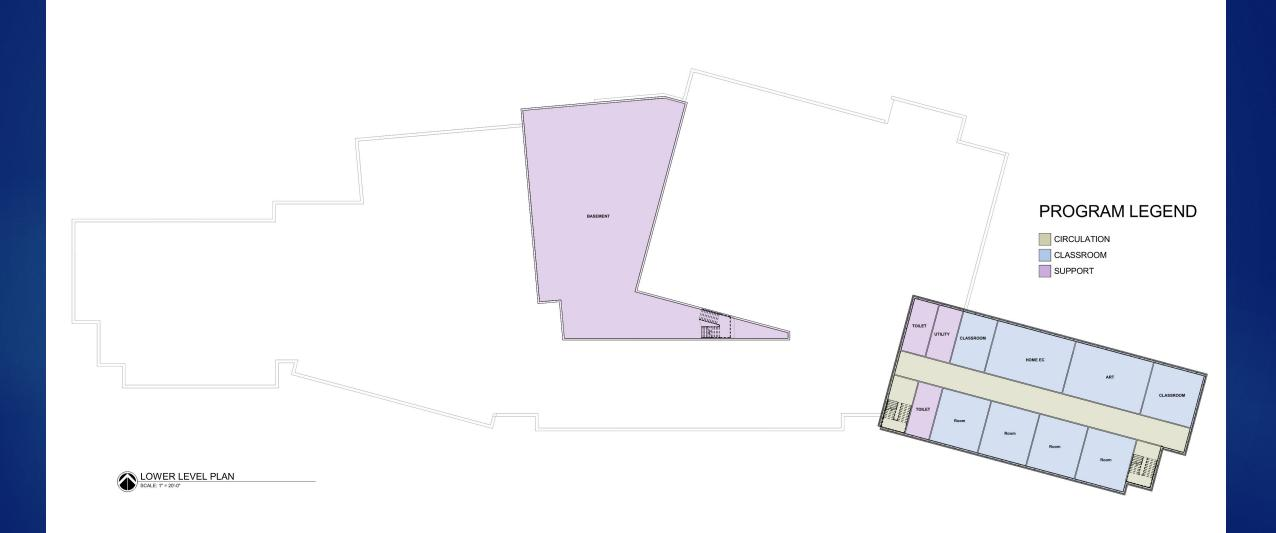












OVERALL SOUTH ELEVATION
SOLE Y- 20'

PARTIAL SOUTH ELEVATION SCALE: 1/8" = 1'-0"



PARTIAL SOUTH ELEVATION SCALE: 1/8" = 1'-0"



PARTIAL SOUTH ELEVATION SCALE: 1/8" = 1'-0"



CONCEPTUAL PROJECT SCHEDULE

Visioning, Site Selection, and Conceptual Designs

SED Review Meeting Stakeholder Interviews

Facilities Committee Review

Design and Budget Development

Board of Education Update Facilities Committee Review

Refinement of Concept Design Scope and Budgets Finalized Bond Resolution Preparation

SEOR Determination

Establish Voter Referendum Date

Voter Information Period

Voter Referendum

Preliminary Design Phase Facilities Committee Review Board of Education Update Preliminary SED Submission

Final Design Phase

Facilities Committee Review Board of Education Update

SED Submission

SED Approval

Bid Opening

Contract Award

Site Mobilization - Site Preparation (fast tracked) Site Mobilization - Building Construction

Commissioning

Occupy Building

Project Closeout

April - July 2020

May 2020 June 2020 July 2020

July - January 2021 August 2020

December 2020

January - February 2021

February 2021 **MARCH** February 2021 **APRIL** February 2021 **APRIL** March 2021 **APRIL** February- May 2021 MAY

JUNE

May 2021

June - August 2021 August 2021 September 2021 September 2021

October 2021 – August 2022

July 2022 August 2022

September 2022

December 2022

February 2023 March 2023

April 2022 April 2023

July - August 2024

July - August 2024

December 2024

Facilities Committee Meeting #7

February4, 2021

What's Next?

- Commission Site Testing and Surveys
- Further Develop Site Plan
- Investigate Utility Connections and Site Access
- Review Educational Program Requirements
- Further Develop Floor Plans
- Develop Building Sections & Elevations
- Prepare Concept Level Estimates
- Discuss Options for Purchase
- BOE Meet, February 11, 2021
- Initiate DEIS and Permit Applications
- Submit Preliminary Data to SED
- Conduct Stakeholder Meetings





Boquet Valley CSD 2020-064 12.07.20 Pre-development and Major Site Expenses max purchase price to equate to Thrall Dam property value Parcel location acreage Youngs Road, Westport 57.5 350000 200000 250000 150000 250000 150000 300000 1900000 -675000 Brainards Forge Rd, Lewis 69.6 -545000 370000 250000 150000 1000000 1770000 Thrall Dam Park, Lewis 100 350000 350000 1225000 60000 15000 150000 300000 assumes land is free and County provides clearing Westport Facility develop adjacent Town property for play fields Elizabethtown Facilty purchase acreage off campus for play fields

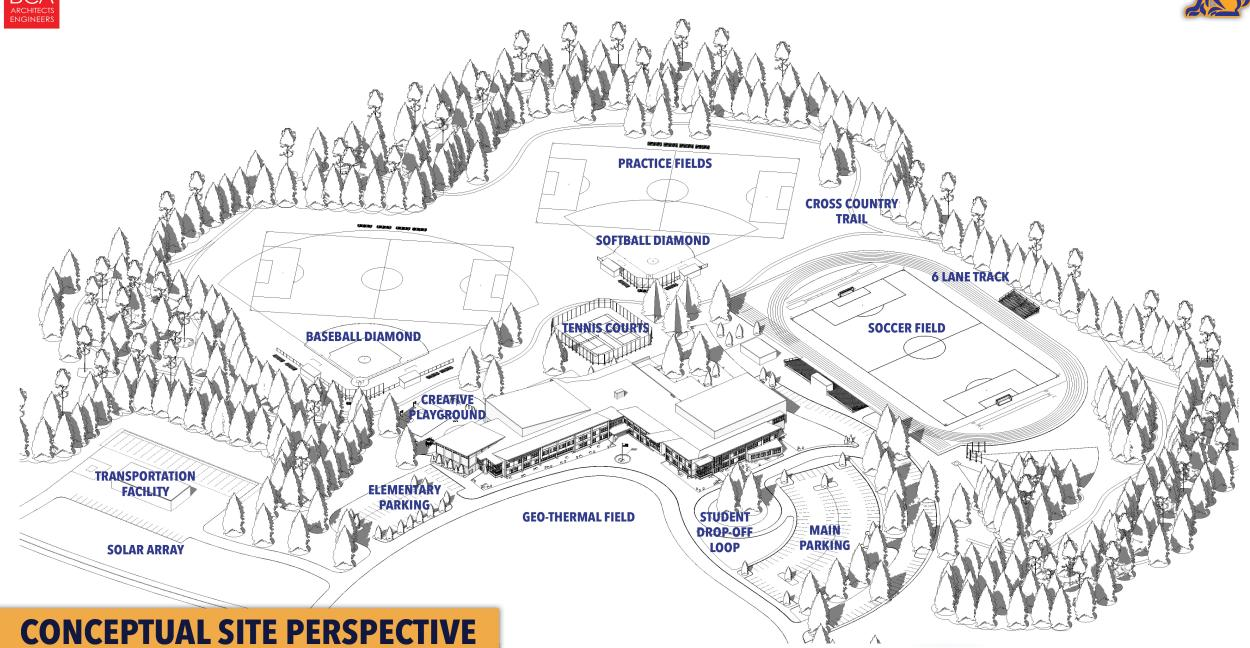


Pre-development Cost Analysis















Boquet Valley CSD 2020-064 08.30.20 Site Selection Matrix Parcel Description **Comments** County Rte 8, Elizabethtown rural use Brainards Forge Rd, Elizabethtown Poor site access conditions yes yes yes high 105 Brainards Forge Rd, Elizabethtown rural use Youngs Road, Westport 57.5 secondary sloping low intensity wooded Brainards Forge Rd, Elizabethtown wooded 249 Brainards Forge Rd, Elizabethtown rural use wooded NYS Rte 9, Elizabethtown hill side site 22.8 hamlet wooded US Rte 9 no hamlet wooded NYS Rte 9, Elizabethtown 53.3 low intensity Bisected by electric utility 770 Stoverville Road, Lewis 14.5 rural use Stoversville Road, Lewis Western property line abutts 87 offramp and is visable 26.31 rural use meadow from 87 corridor meadow Stoversville Road, Lewis wooded meadow, Brainards Forge Rd, Lewis Wood lot buffers 87 from view. Black River flood zone. wooded 7 Thrall Dam Park County would donate property and clear land.



Westport Facility

Elizabethtown Facilty

Site Selection Analysis

school



could incorporate fairgrounds acreage to expand site

lacks adequate area for sports fields